Forecasting Great Lakes Water Levels Across Multiple Time Scales

### Andrew Gronewold, Ph.D., P.E. drewgron@umich.edu

University of Michigan School for Environment and Sustainability Department of Civil and Environmental Engineering Department of Earth and Environmental Sciences

June 2020



(a)











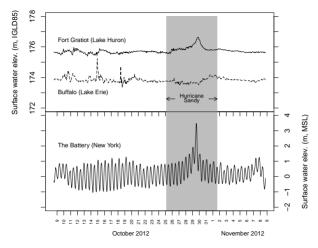


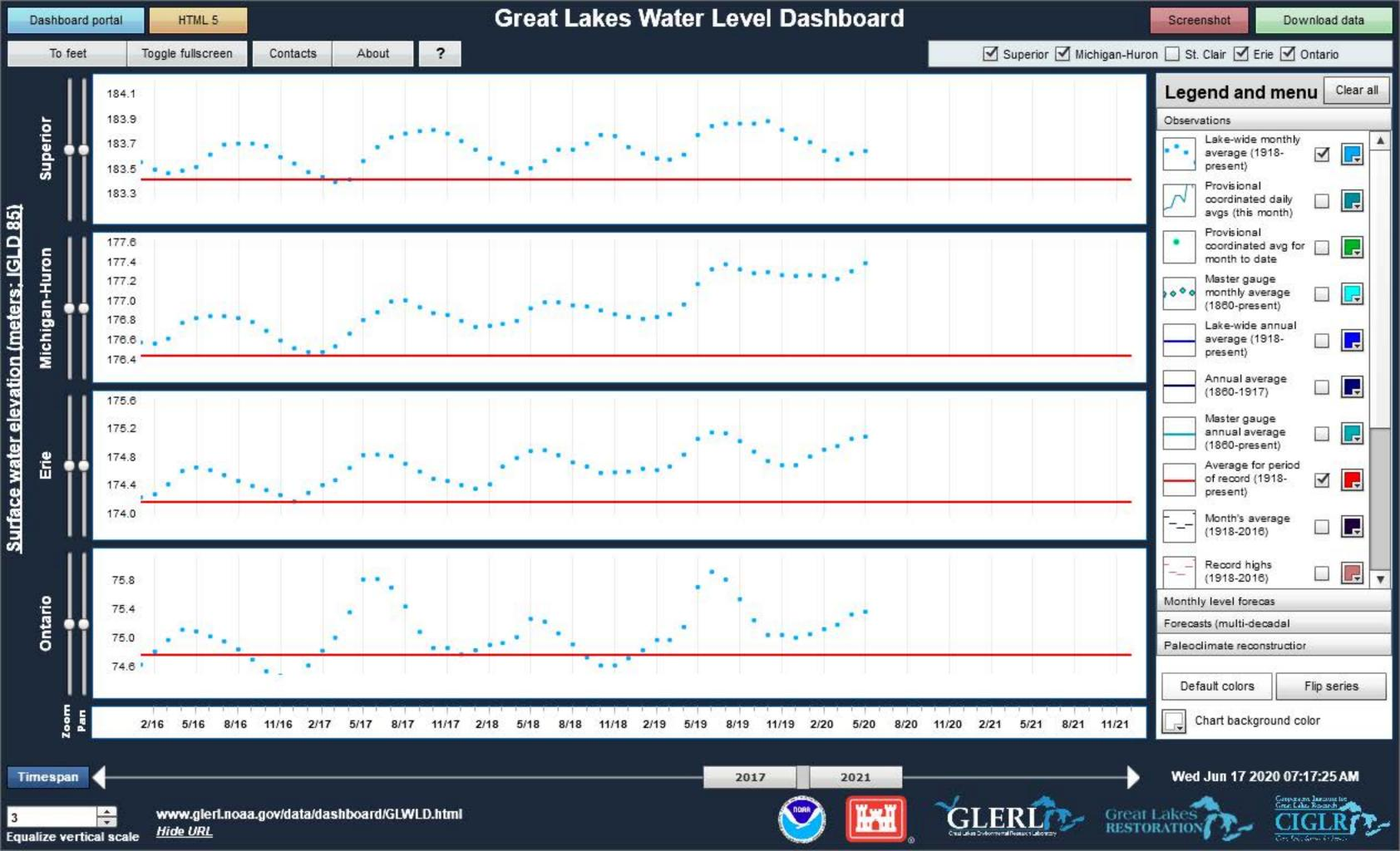




### Final thoughts









# Water Level Forecasting (multi-decadal)

Lakes Michigan-Huron and Erie



Generated by the Great Lakes Dashboard: http://www.glerl.noaa.gov/data/gldb







Great Lakes

# Outline





### Final thoughts



Credit: David Babb, Penn State University

Continental Arctic (cA)

Maritime Polar (mP)

> Continental Polar (cP)

> > Maritime Polar (mP)

Continental Tropical (cT)

Maritime Tropical (mT)

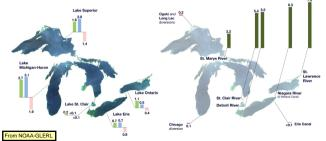
Maritime Tropical (mT)


#### Runoff

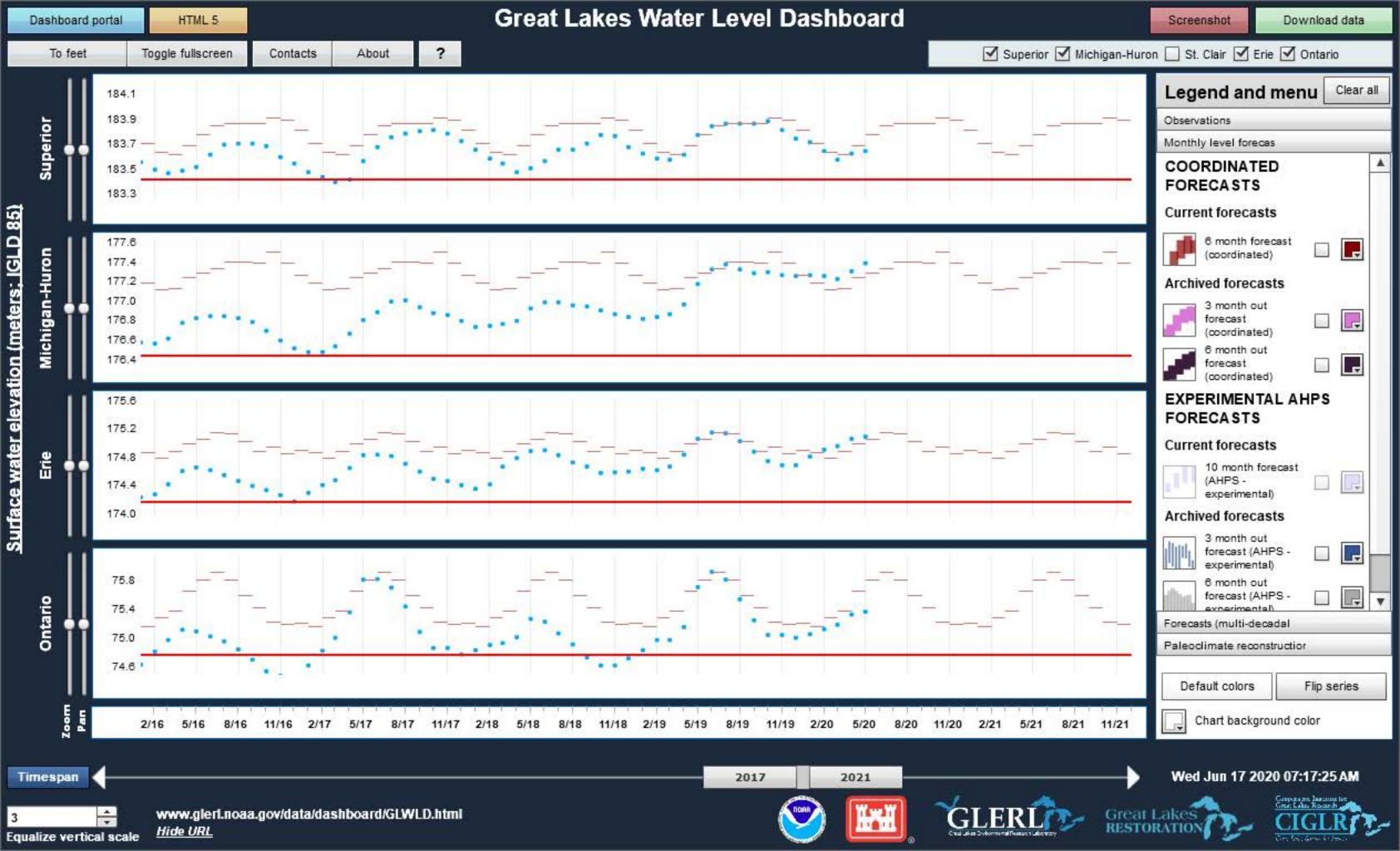
- Overlake Precipitation
- Overlake Evaporation

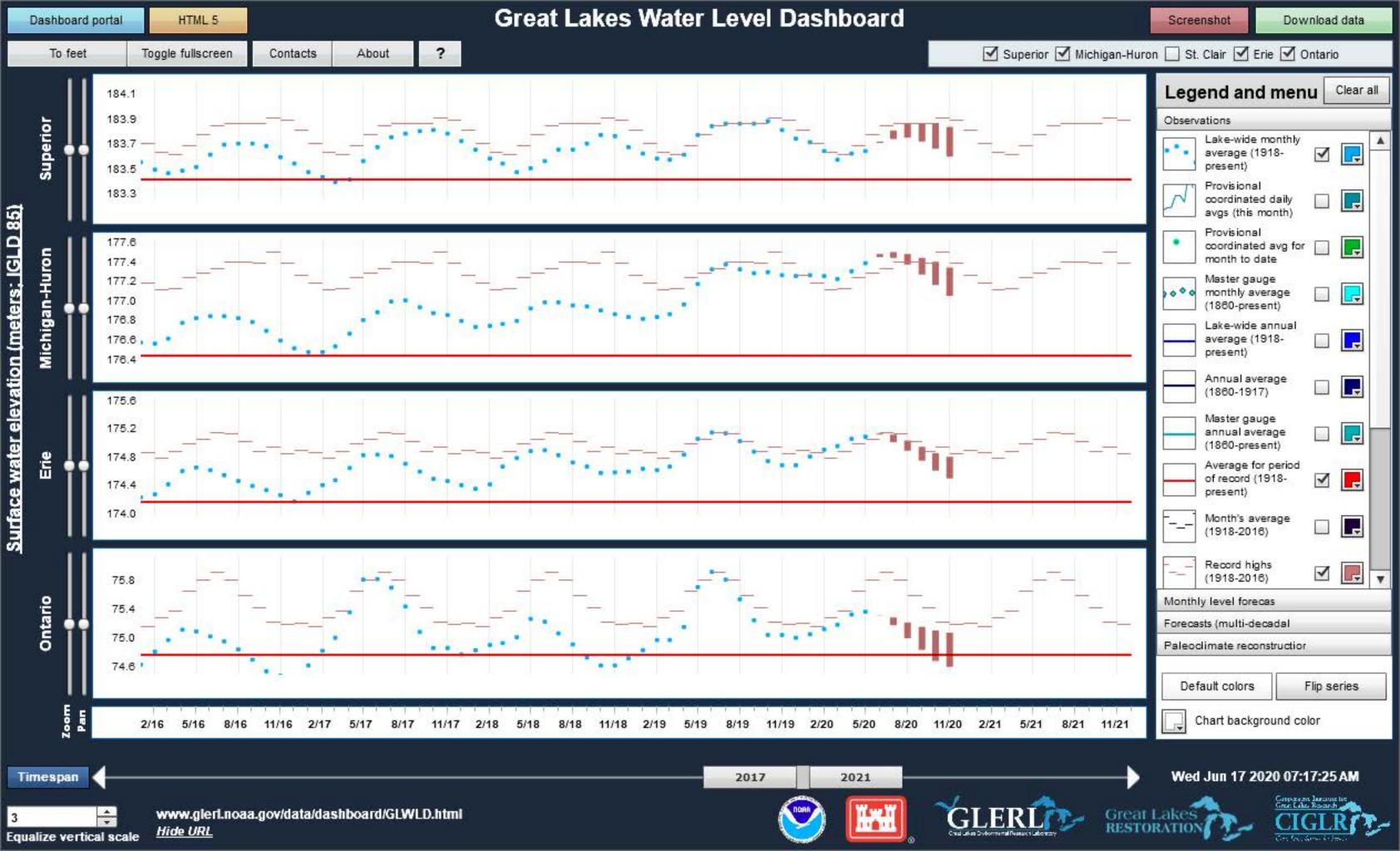
- Flow Between Lakes
- Diversions

All values are averaged over the period 1950-2010 and are in thousands of cubic meters per second.









# Outline



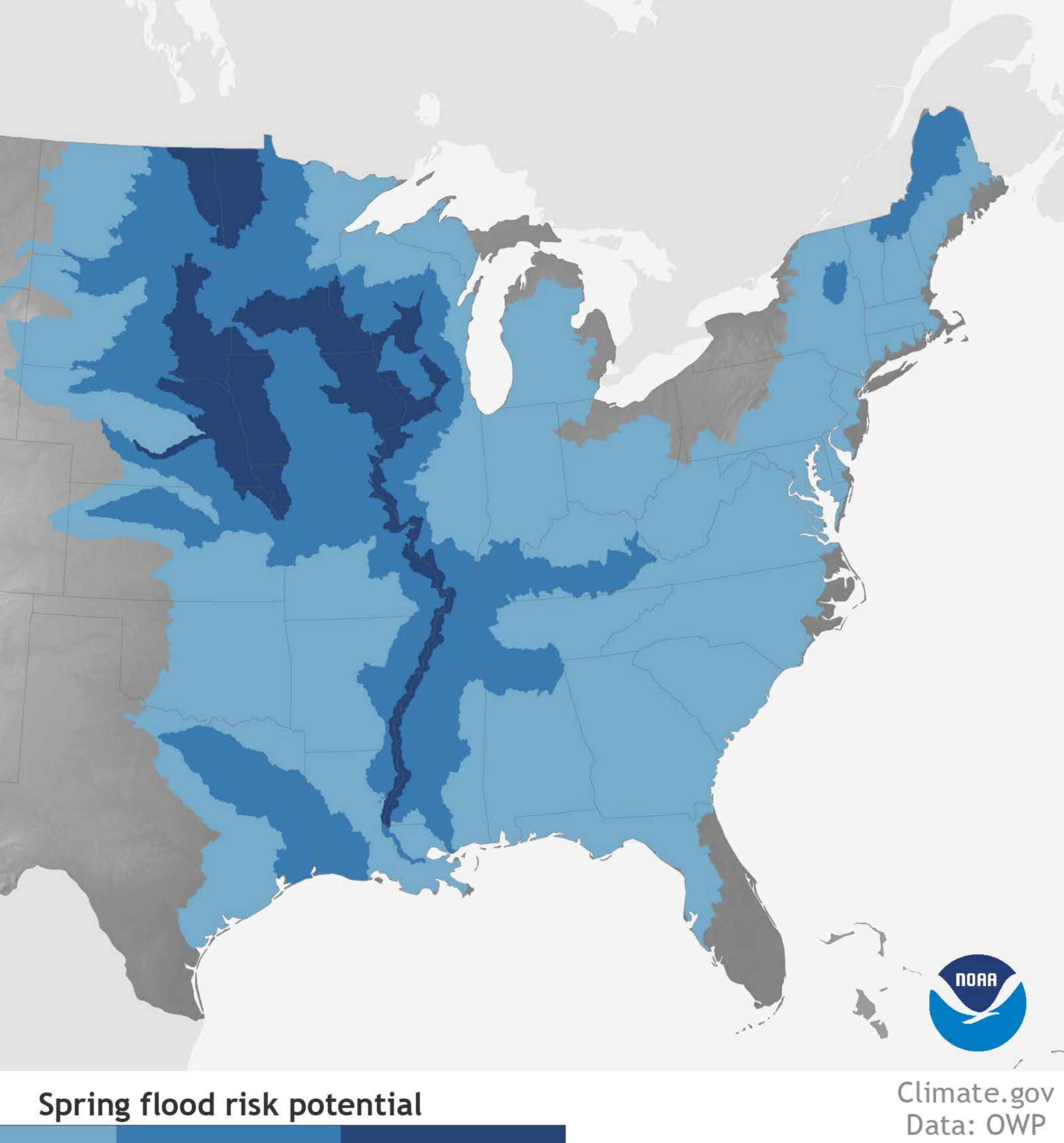






Flood Outlook for March - May Issued 2019 Mar 21

minor



moderate

major



Forecasting Great Lakes Water Levels Across Multiple Time Scales

### Andrew Gronewold, Ph.D., P.E. drewgron@umich.edu

University of Michigan School for Environment and Sustainability Department of Civil and Environmental Engineering Department of Earth and Environmental Sciences

June 2020



(a)